
Client- Charters Towers Regoinal Council i4 Project No.- 1621 Project - Mining Memorial

Mosman Street Drainage Reserve Walking Track

	Sheet List							
Sheet Number	Sheet Name							
000	COVER PAGE							
010	SITE PLAN - OVERALL							
011	SITE PLAN - STRUCTURES							
200	STRUCTURE 1 - FLOOR PLAN & ROOF PLAN							
201	STRUCTURE 1 - ELEVATIONS							
202	STRUCTURE 1 - DETAILS							
210	STRUCTURE 2 - FLOOR & ROOF PLAN							
211	STRUCTURE 2 - ELEVATIONS							
212	STRUCTURE 2 - DETAILS 1							
213	STRUCTURE 2 - DETAILS 2							
220	STRUCTURE 3 - FLOOR PLAN & ROOF PLAN							
221	STRUCTURE 3 - ELEVATIONS							
222	STRUCTURE 3 - DETAILS 1							
223	STRUCTURE 3 - DETAILS 2							
230	PROPOSED STRUCTURE 4							
231	STRUCTURE 4 - ELEVATIONS							
300	PROPOSED ELEVATIONS							
900	SIGNAGE - SHEET 1							
901	SIGNAGE - SHEET 2							



## NOT FOR CONSTRUCTION

GENERAL NOTES

1. FIGURED DIMENSIONS TAKE PRECIDENCE
OVER SCALED DIMENSIONS
2. VERIFY ALL DIMENSIONS SEFORE
COMMENCING ANY WORK

PROJECT MINING CLIENT Chart LOCATION Mosm

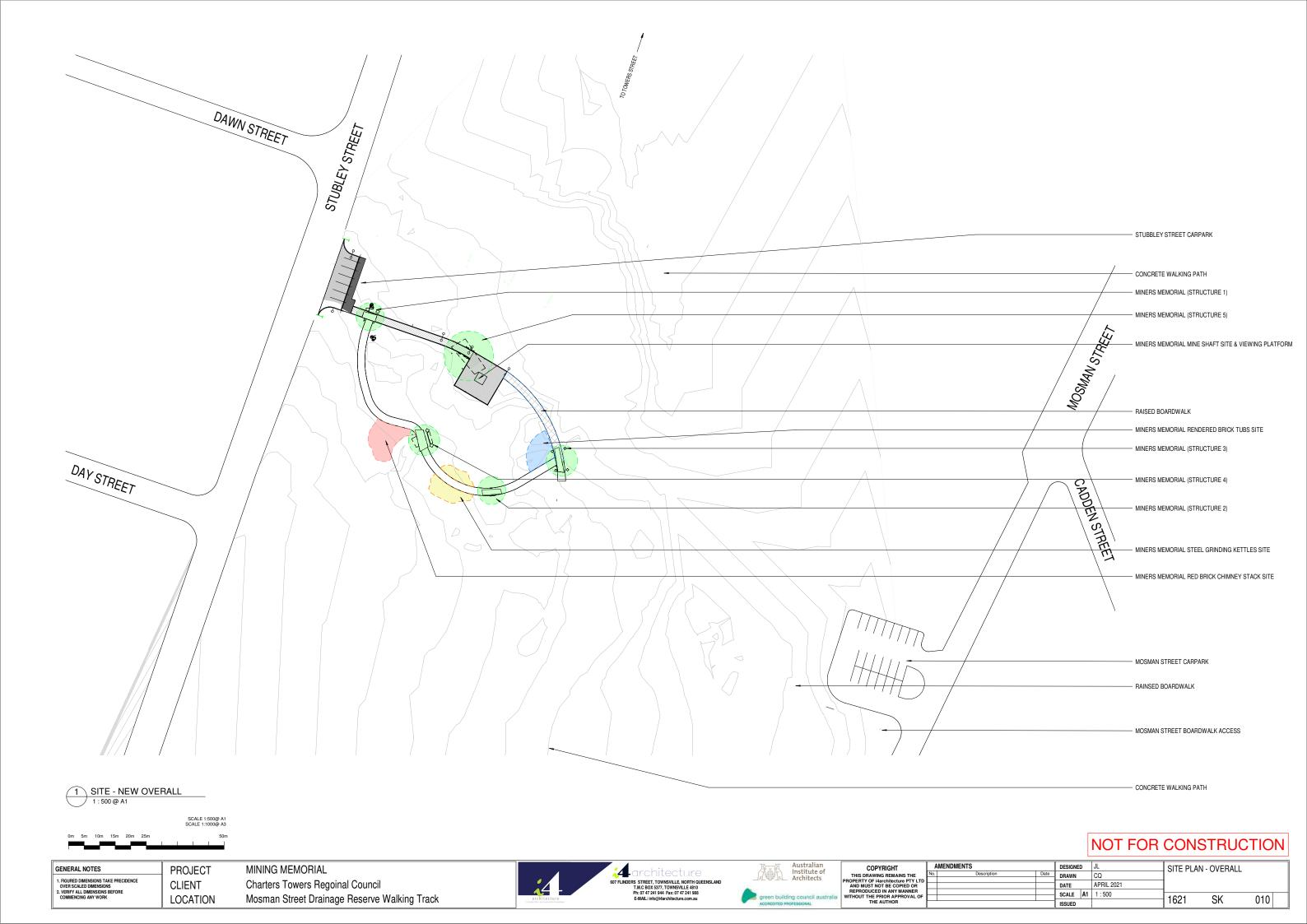
MINING MEMORIAL Charters Towers Regoinal Council Mosman Street Drainage Reserve Walking Track

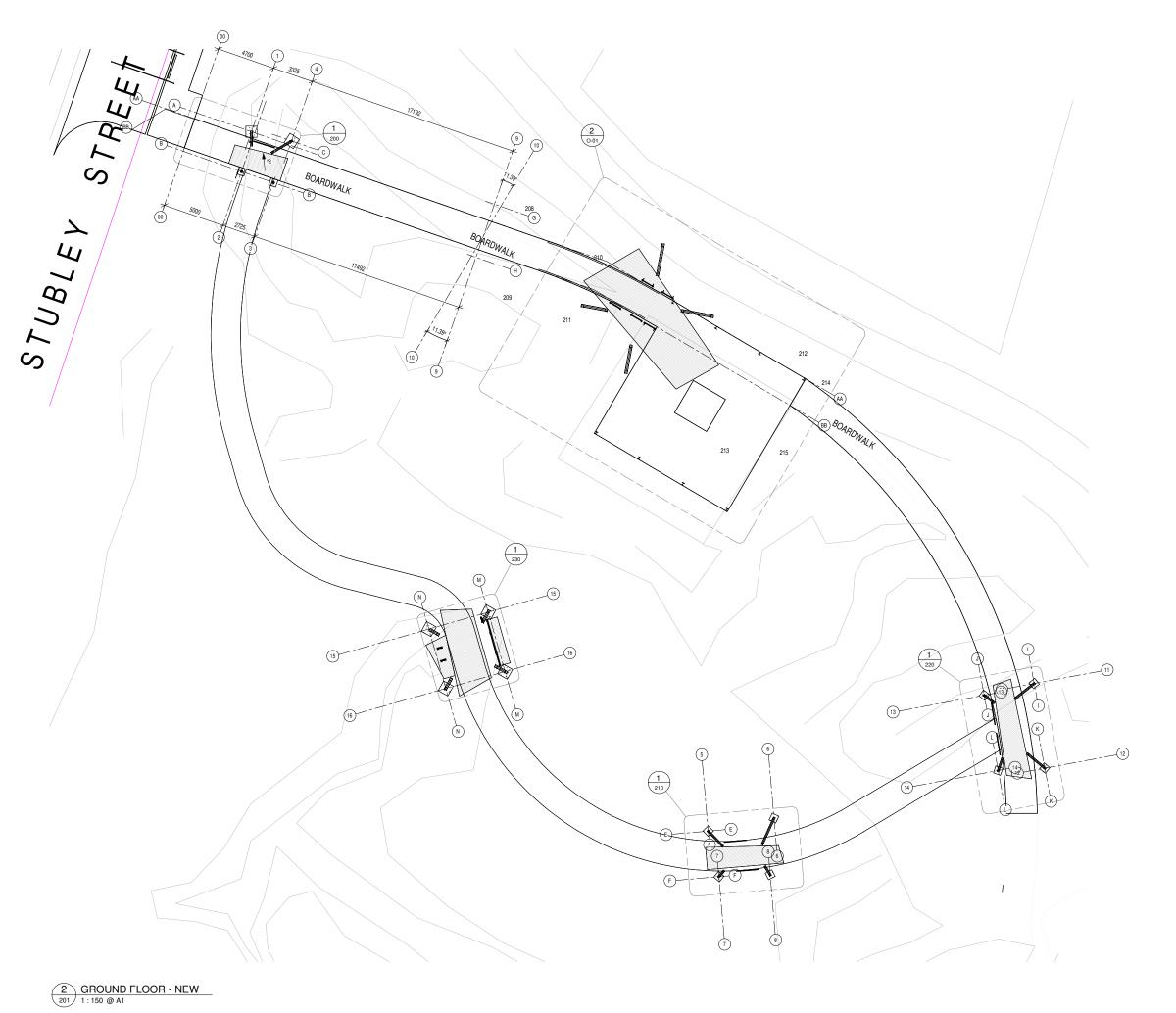




COPYRIGHT	AM	
THIS DRAWING REMAINS THE	No.	
ROPERTY OF i4architecture PTY LTD	1	Р
AND MUST NOT BE COPIED OR		L
REPRODUCED IN ANY MANNER		Г
WITHOUT THE PRIOR APPROVAL OF		Г


MENDMENTS	DESIGNED		JL	COVER PAGE			Т	
Description	Date	DRAWN		co	1 0012111 7102			
PRELIMINARY Date 1		DILATIT			4			
		DATE		APRIL 2021				
		SCALE	A1					
		SCALE	AI		1001	CIZ	000	
	ISSUED		Date 1	1621	SN	000		





ABBRIEVIATIONS

CODE DESCRIPTION



## REAL PROPERTY INFO

LOT ? ON ??? SITE AREA: ????m² PROPOSED NEW RESIDENCE : ???m²

## SITE NOTES:

- TENDERERS MUST REFER TO THE "WORKING ON DEPARTMENT OF EDUCATION (DoE) FACILITIES" DOCUMENT TO ENSURE ALL ALLOWANCES HAVE BEEN MADE AS REQUIRED TO CONFIRM TO THE CONDITIONS OF THE CONTRACT.

- IT IS A REQUIREMENT THAT ALL TENDERS INFORM THEMSELVES OF SITE CONDITIONS BY ATTENDING SITE FOR AN INSPECTION PRIOR TO SUBMITTING A TENDER. PERMISSION TO VISIT THE SITE DURING TENDER MUST BE OBTAINED FROM THE PROJECT MANAGER AND SCHOOL.

- TENDERERS ARE TO ALLOW FOR ALL FENCING, BARRICADING, SCAFFOLDING ETC, NECESSARY TO MEET WORK PLACE HEALTH AND SAFETY COMPLIANCE. CONTRACTORS SITE ACCESS TO BE 1.8m HIGH TEMPORARY FENCING LINED WITH DUST LINING.

- CONTRACTORS TO REVIEW ASBESTOS REGISTER, AVAILABLE FROM THE SCHOOL, PRIOR TO COMMENCING WORKS ON SITE. THE CONTRACTOR IS RESPONSIBLE FOR NOTIFIYING THE PROLECT MANAGER IMMEDIATELY OF ANY SUSPECTED ASBESTOS MATERIAL IN THE AREA OF WORKS.



## NOT FOR CONSTRUCTION

GENERAL NOTES

1. FIGURED DIMENSIONS TAKE PRECIDENCE OVER SCALED DIMENSIONS

PROJECT
CLIENT
LOCATION

MINING MEMORIAL

Charters Towers Regoinal Council Mosman Street Drainage Reserve Walking Track







COPYRIGHT	
THIS DRAWING REMAINS THE	N
PROPERTY OF i4architecture PTY LTD	L
AND MUST NOT BE COPIED OR	Г
REPRODUCED IN ANY MANNER	г
WITHOUT THE PRIOR APPROVAL OF	г
THE AUTHOR	⊢

DESIGNED		JL	SITE PLAN - STRUCTURES		
DRAWN DATE		CQ			
		APRIL 2021			
SCALE	<b>A</b> 1	As indicated	1001	CIZ	011
ISSUED			1621	5N	UII
	DRAWN DATE SCALE	DRAWN DATE SCALE A1	DRAWN         CQ           DATE         APRIL 2021           SCALE         A1         As indicated	DRAWN         CQ           DATE         APRIL 2021           SCALE         A1           As indicated         1621	DRAWN   CQ   STEPLAN - STRUCTO